

November 2024

#### **WGIC UPDATES**

WGIC Horizons 2025 - Register Now!



WGIC Horizons 2025 offers a unique opportunity to connect with industry leaders, innovators, and visionaries from around the world. Through thought-provoking discussions, you'll engage with the latest trends, advancements, and opportunities across the geospatial sector.

Explore the innovative solutions and business approaches within the geospatial industry, shaping the trajectory of Geospatial in Everything, Geospatial for Everyone and our collective sustainable future. Mark your calendar: April 27-29, 2025, at the iconic Denver Art Museum, Colorado, USA.

Mark your calendar: April 27-29, 2025, at the iconic Denver Art Museum.

**Register Today!** 

#### **INDUSTRY UPDATE**

**WGIC Members Contribute to NSDI Strategic Plan 2025-2035** of the US

# **Building the Geospatial Future Together—** The NSDI Strategic Plan 2025–2035





October 2024

Data Committee (FGDC) Steering Committee and endorsed by the National Geospatial Advisory Committee (NGAC) on October 16, 2024. The final plan, Building the Geospatial Future Together, is available at: <a href="https://www.fgdc.gov/nsdi-plan/nsdistrategicplan2035">https://www.fgdc.gov/nsdi-plan/nsdistrategicplan2035</a> This plan presents an ambitious vision for a unified national geospatial ecosystem,

Infrastructure (NSDI) Strategic Plan, which was approved by the U.S. Federal Geographic

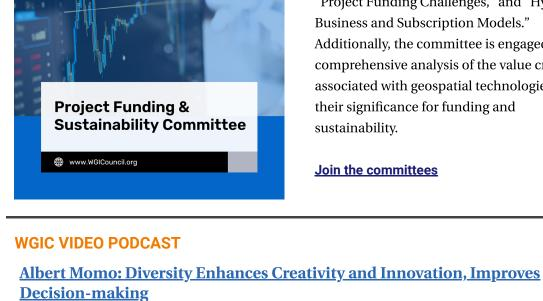
WGIC members supported and contributed to the 2025-2035 National Spatial Data

will work closely with stakeholders to implement the plan. **COMMITEE UPDATES** 

emphasizing collaboration, innovation, and technology to address critical challenges. FGDC

### Navigating Project Funding: Hybrid Models and Value Creation in Geospatial Sector

#### The Project Funding & Sustainability Committee is currently addressing several key topics, including "Raising Finance,"



Business and Subscription Models." Additionally, the committee is engaged in a comprehensive analysis of the value creation associated with geospatial technologies and their significance for funding and sustainability. Join the committees

"Project Funding Challenges," and "Hybrid



Watch here **Uday Patil, TechG-X: There is a Growing Demand for Climate Modeling and Climate Risk Profiling** 



Uday Patil, Founder & Director of TechG-X, explores innovative strategies for addressing climate risks and enhancing asset resilience using geospatial technology. As climate risk assessment gains urgency, particularly in North America, TechG-X empowers businesses, governments, and the public sector to mitigate impacts and make data-driven decisions.

Through its collaboration with WGIC and commitment to climate-focused geospatial

services, TechG-X is driving resilience and sustainability across industries.

AMERICA.

<u>Julia Wagemann, Women+ in Geospatial: Systemic Biases Exist,</u> **Be Aware of Them** 




Julia Wagemann, Co-Founder and Director of Women+ in Geospatial, sheds light on the transformative power of mentorship, networking, and community-building to empower women and underrepresented genders in the geospatial industry. She emphasizes how inclusive work culture and intentional DEI practices not only support personal and professional growth but also drive innovation and sector-wide progress. Women+ in Geospatial, recognized with the WGIC DEI Trailblazer 2024 – Advocacy Award, exemplifies impactful advocacy through its Inspire, Unite, and Empower principles.

Watch here

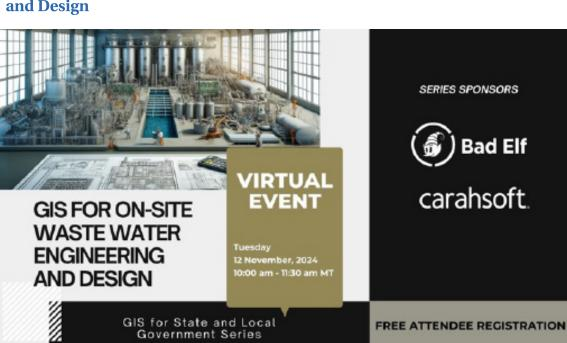
#### **EVENTS & OUTREACH**

#### **Exploring Geospatial Innovation at Trimble Dimensions**



WGIC participated in the Trimble Dimensions User Conference at The Venetian Resort in Las Vegas, USA, hosted by Trimble, WGIC Patron Member. The event brought together global industry leaders and innovators, offering a unique opportunity to engage with forwardthinking professionals, partners, and peers who are shaping the future of geospatial technology.

# **Aaron Addison Moderates Webinar on Wastewater Engineering**



WGIC participated in the I-GUIDE Forum 2024 in Jackson, Wyoming, USA, representing the private sector and emphasizing how its perspectives can be integrated into academia. The forum, focused on Convergence Science and Geospatial AI for Environmental Sustainability, brought together experts to explore innovative solutions for sustainability challenges.

# Sustainability Discussions at SOS and BlueFIN 2024

Helen Gilmartin and WGIC Board Members Contribute to Ocean



WGIC Associate Director Helen Gilmartin attended the World Ocean Council's Sustainable

Ocean Summit (SOS2024) and Global Blue Finance Summit (BlueFIN), held alongside the

Smart City Expo (SCEWC24). WGIC member companies, including TomTom, Bentley Systems, Hexagon, and Esri, actively participated in these events. Board Members Pooja Mahapatra and Dr. Hannah Brocke contributed to a thought-

provoking panel, "Data for Speed and Scale in Ocean Sustainability," exploring the Digital

Ocean, Big Ocean Data, and Ocean IoT. Pooja also joined a panel discussion on leveraging space technology to support the sustainable blue economy. In addition, our partner Global Covenant of Mayors for Climate & Energy (GCoM) ran several events aimed at connecting the cities to the businesses that can help them implement their goals. WGIC Advocates for "De-jargonizing" Technology for Progress



WGIC's Derek Clarke Highlights Private Sector Role at UN-GGIM: Africa Meeting

meaningful progress in areas like food security, climate action, and sustainable development. 



From left to right: Richard Estephan (Esri), Derek Clarke (WGIC), and Richard Budden (Esri)

Derek Clarke, WGIC Advisor – UN Entities, participated in the 10th meeting of UN-GGIM:

Africa, held at the UN Economic Commission for Africa (UN-ECA) headquarters in Addis Ababa, Ethiopia. During the plenary session, Derek highlighted the private sector's contributions to UN-GGIM initiatives.

## **Horizons Newsletter Next Edition – December 2024 Subscribe to Horizons Newsletter**





Contact info@wgicouncil.org

Fluwelen Burgwal 58, 2511 CJ, The Hague, The Netherlands

unsubscribe from this list.

©World Geospatial Industry Council